

GCSE (9–1) Geography A (Geographical Themes) J383/01 Living in the UK today Sample Resource Booklet

Version 1.2

Time allowed: 1 hour

INSTRUCTIONS

• Do not send this Resource Booklet for marking. Keep it in the centre or recycle it.

INFORMATION

• This document has **12** pages.

2

3

Fig 1

Relief map to show upland areas of the UK

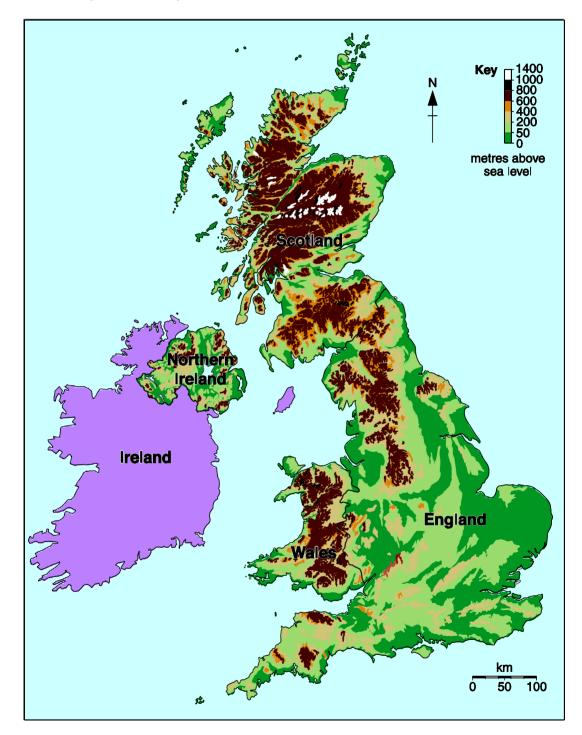


Fig. 2

Photograph of an upland area in the UK





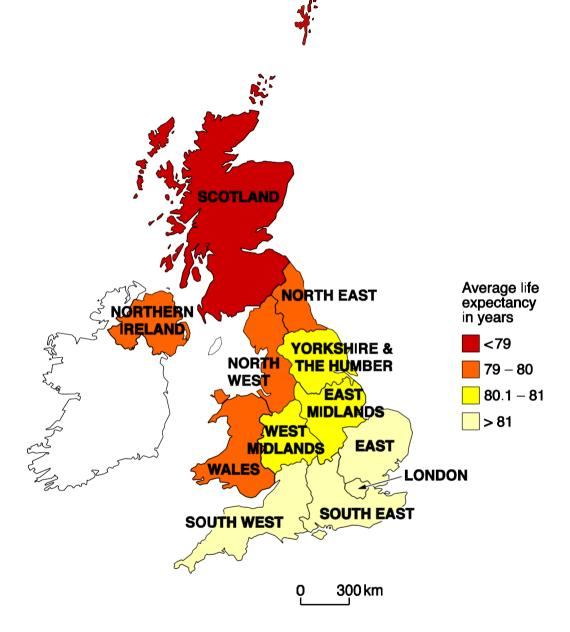
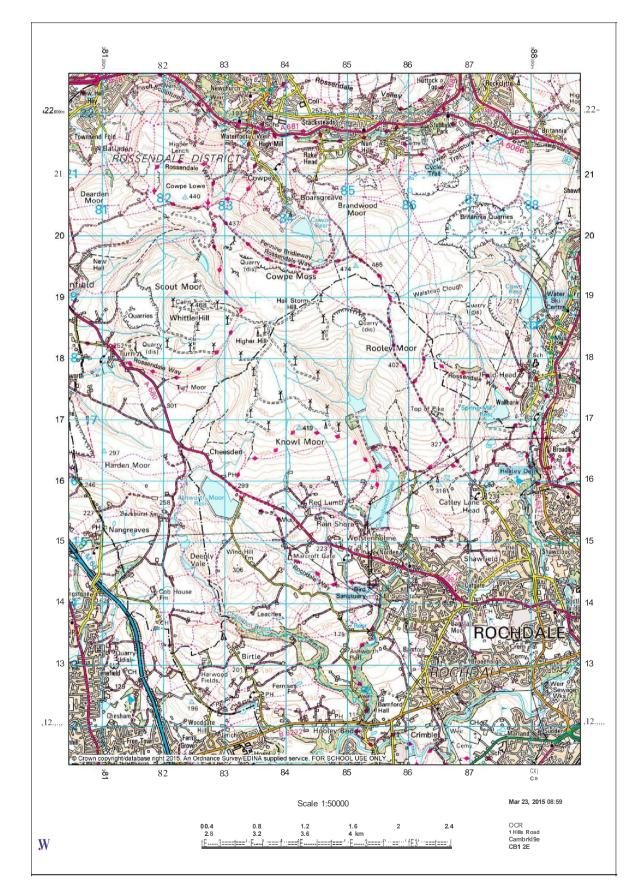


Fig. 4



OS Map Extract in North West England

6



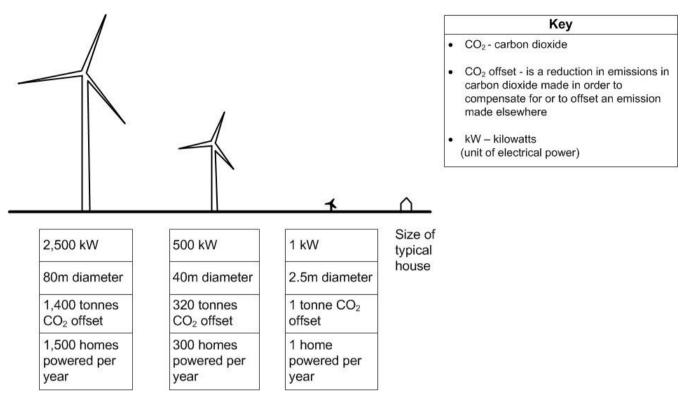
OS Landranger / 1:50 000 Scale Colour Raster

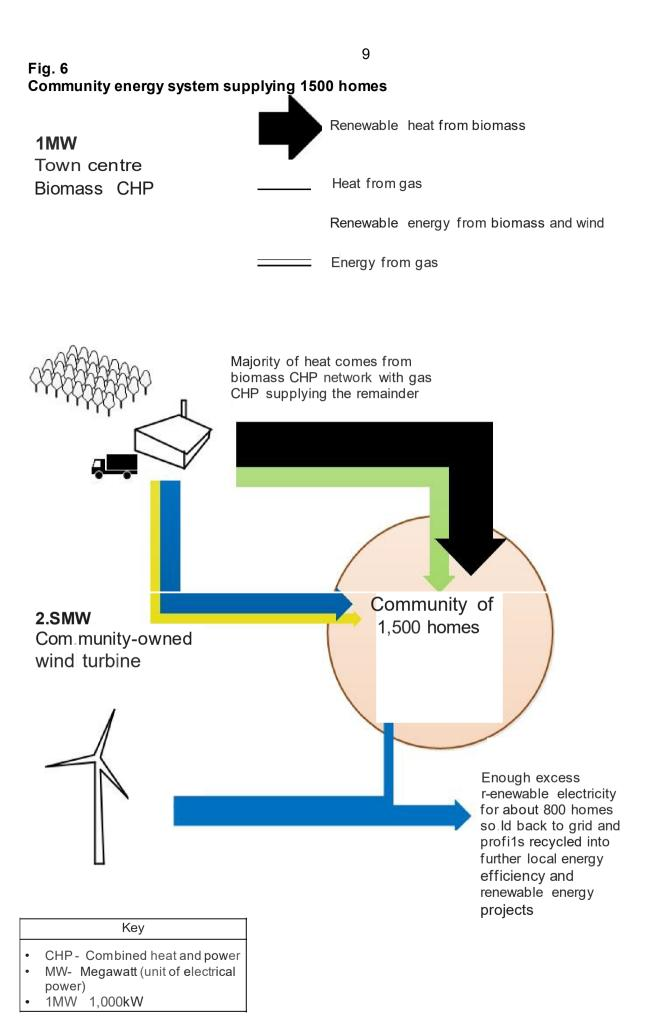
	[Communications,)	[General Information]
ROADS At() PATMS	VOES DE COMMINICATION STRASS L.LID WEGE: Jaad NIII MCNURJ righbol_,	LALO FEATURES $V,; \mbox{LandfillMttlor heap}$
Junction number 1	0 Mott:Mw.lv(dullt.lrtlli; /Jadu ti , == 1.Jec,lindl!MNIc:111 Aumbahnkw b∭nighlfSoffvkPL8Mon wd AnachbM MJWWe rnnerdk Mt.GNUg_JUT	Ellerbriegtes-JHB111VPIn for gel.cliffberentin IndaetHinsched fU-s, (an owfrdatii <iiiifbenof nocemtriqu(.wood<="" td=""></iiiifbenof>
A470 . <i>i.</i> C	war Prim.iryflouw Primary rou11n rm II geworx. of re0111, ncl.d throw, IOUHI which Fstlauti cont f mobrwa, Y @m	
Fwibridge A493 Passerelle Fussgänger	Mainrold Bolui'Ptinci)alA	Bustoauch al on CilisStuerura PklilomänHintal.ourd Cun-inORDHrf NCeobyonrJp; Foestry Consmission land N011.
Nicht eingezäunt B 4518	S rlfīmEl8i.i	행함아·₩М of dome Ea Qualita Tree, Later STTE OPMI
A 955 -CD Bridge Pont Brucke	acould KF Hid NumberLife V acould KF Old chi NumberLife V acould KF Old chi Acould SF Old chi Acould Set NumberLife V Acould Set NumberLife V </td <td>Obronhlip Tinguillengill Tinguillengill Tinguillengill Tinguillengill Tinguillengill Tinguillengillengille Tinguillengillengille Tinguillengillengille Tinguillengillen</td>	Obronhlip Tinguillengill Tinguillengill Tinguillengill Tinguillengill Tinguillengill Tinguillengillengille Tinguillengillengille Tinguillengillengille Tinguillengillen
OUUST If£0RMA110N	Tourist Information) RENSEIGNEMENTS TOUTISTIQUE:S TOURISTENFORMATION A Climp Illibrawan .t111	JI88REVATIONS SM ou, wfb Hof hlU1.51 CH CLJbholii CG C.m11. PC PUBH程任SounderSource for MW., P 26開始1 1、 Town hall Gullet, 111.or=CJINLifff1
Point di!we Auuichipu nkt Vi1i1orciilintnil t po11v1Mteur1.	 = "::,1:einr:i CilfavnM Sellmd placK of borg Inflift Endmitt. dun InUlrit tollRitgoe paniculief A.u.;gewaht.th Platz: wnuntti&ch m IntMuH 	ARCHAE OLO GICA L AND HISTORICA LINFORMA TIO N + Sdođajlej uli v TIA Rottwi
Besuciherzentnm W111k1Trillili PrijiUNde- Wards, yg,e Nätuiereserve R@urwnat1J_111 N61UfCMJUgebil Parking	A.u.;gewaht.tttr/Hatz: wnuntt&ch mintMuH Informa&Gficentii,110/Bill/111111 ion111 D Office d& tourint. owen toute rtnnee Jen eaism Informatiotubin>, g zjakig / 111h,onal Pk.mc:tke Emplici1Mat dil! pig11e-nigu11 Pisknicktilati	.;,- Wilds,andwuil Pd. NimRomoo Internil 1.60", Wildlid, by Englill Wilds for F9.1 rid 1.nd 1.heRoy II com 50 as of weithten d HState D1 Merrar of h B or Scooland , W ROCK FEATURES Outcom
Parking P.ar'kpl.tz Youth holt1-1 Auberge d @20MSY JU9"ndherbiN"CM Golf cou**# or filkli	Park & Ride, all year / seasonal Park & Ride, ganzjährig / sakonal Park & Ride, ganzjährig / sakonal C T-tiphone public-inidial i 11 si, MSHXEII U.I. n. e. Fillationmi d'alignMa'urginicit Teilithorit d'alignMa'urginicit Teilithorit / Noth&ItUI. 11 Teilithorit / Noth&ItUI. 11	Outrop 3 Soft Soft Soft
I'll'Imllin d@gdf Golfi>htz ∷ Jardin Garten	<pre>@ : d : iv/ Ettd.ung / Frwluit- / Sportzentrum (C) Hi: i:[=hl Welt@rbe. ne</pre>	

8



Carbon dioxide emissions compared to wind turbines used to power homes





Summary of updates

Date	Version	Details	
July 2021	1.1	Updated copyright acknowledgements.	
January 2024	1.2	Updated as part of accessibility improvements.	

Copyright Information:

- Fig. 2: © © Mark Sunderland Photography. Reproduced by permission of Mark Sunderland, www.marksunderland.com
- Fig. 4: OS map extract of North West England © Crown copyright (2015) Ordnance Survey (100043707)
- Fig. 5: Image from The Town and Country Planning Association (TCPA), Sustainable Energy by Design, p38.
- Fig. 6: Image from The Town and Country Planning Association (TCPA), Sustainable Energy by Design, p32.

OCR is committed to seeking permission to reproduce all third-party content that it uses in the assessment materials. OCR has attempted to identify and contact all copyright holders whose work is used in this paper. To avoid the issue of disclosure of answer-related information to candidates, all copyright acknowledgements are reproduced in the OCR Copyright Acknowledgements booklet. This is produced for each series of examinations and is freely available to download from our public website (www.ocr.org.uk) after the live examination series.

If OCR has unwittingly failed to correctly acknowledge or clear any third-party content in this assessment material, OCR will be happy to correct its mistake at the earliest possible opportunity.

For queries or further information please contact the Copyright Team, First Floor, 9 Hills Road, Cambridge CB2 1GE.

OCR is part of the Cambridge Assessment Group; Cambridge Assessment is the brand name of University of Cambridge Local Examinations Syndicate (UCLES), which is itself a department of the University of Cambridge.



GCSE (9–1) Geography A (Geographical Themes) J383/01 Living in the UK Today Sample Question Paper

Date – Morning/Afternoon

Time allowed: 1 hour



You must have:

• the Resource Booklet (inside this document)

You may use:

- a ruler (cm/mm)
- a piece of string
- a scientific or graphical calculator



First name	
Last name	
Centre number	Candidate number

INSTRUCTIONS

- Use black ink. You may use an HB pencil for graphs and diagrams.
- Write your answer to each question in the space provided. If you need extra space, you should use the lined pages at the end of this booklet. The question number(s) must be clearly shown.
- Answer all the questions.

INFORMATION

- The total mark for this paper is **60**.
- The marks for each question are shown in brackets [].
- Quality of extended responses will be assessed in questions marked with an asterisk (*).
- This document has **16** pages.

ADVICE

• Read each question carefully before you start your answer.

Landscapes of the UK

1		
(a)	Look	at Fig. 1 in the Resource Booklet.
(i)	Iden	tify two features of the distribution of upland areas over 400m shown on the map.
	1	
	2	

(ii) Which one of the following is not likely to be located in an upland area of the UK?

- A Nuclear power station
- B Sheep farm
- C Ski resort
- **D** Water storage reservoir

Write the correct letter in the box

(b) The table below names four processes of erosion which take place within a river basin. Use arrows to match each process of erosion with the correct description.

One has been done for you.

Process of erosion		Description
		Pebbles and rocks collide with each
Abrasion		other, reducing their size and making
		them smoother.
		A chemical reaction occurs when
Attrition	· · · · · · · · · · · · · · · · · · ·	slightly acid water dissolves calcium to
		break down rocks such as limestone.
		The power of moving water which is
Solution		forced against river banks causing them
		to collapse and be washed away.
		Small rocks carried by the river wear
Hydraulic action		away the bed and banks of the river.

[2]

[1]

Describe how the landscape in Fig. 2 is characteristic of an upland area. (i) [3] (ii) Explain the stages in the formation of a gorge. _____ [3]

(C)

Look at Fig. 2 in the Resource Booklet.

CASE STUDY

	A UK coastal landscape
	Name of coastal landscape area in the UK
(d)*	Examine how far human activity has positively impacted the coastal landscape in your chosen area.
	[8]

People of the UK

- 2
- (a) Look at Fig. 3 in the Resource Booklet.
- (i) Which **one** of the following correctly ranks the regions shown in **Fig. 3** from highest to lowest average life expectancy?

	Highest average life expectancy			Lowest average life expectancy
Α	London	Yorkshire and	North East	West
		The Humber		Midlands
В	South East	Yorkshire and	Northern	Scotland
		The Humber	Ireland	
С	South West	North West	Scotland	East
				Midlands
D	West	Wales	East	North East
	Midlands			

Write the correct letter in the box.

[1]

[2]

(ii) Suggest **two** reasons for the regional variation in average life expectancy between London and Scotland, as shown in **Fig. 3**.

(b)	Expla	ain how investment in infrastructure can lead to uneven development within the UK.	
			•
			•
			•
			•
			•
			•
			[4]
(c)	Expla	ain two effects of an ageing population in the UK.	
	1		
	2		

(d) Discuss the social and economic impacts of immigration on the UK in the 21st century.

[6]

UK Environmental Challenges

- 3 Look at Fig. 4 in the Resource Booklet. In 2010 Rochdale experienced a flood which caused chaos for local people. (a) Using Fig. 4, give one piece of evidence from the map which suggests that Rochdale could experience another flood? [1] **Case Study** A flood event in the UK caused by extreme weather conditions Name of UK flood event: Explain the effects of the UK flood event on people. (b)
- (c) Look at Fig. 4 in the Resource Booklet.
- (i) In which **one** of the following grid squares are wind turbines located?
 - A 8216
 B 8217
 C 8417
 - **D** 8517

Write the correct letter in the box.

J383/01

[4]

(ii) Using Fig. 4, describe the relief of the land where the wind farm is located.

[3]

Look at Figs. 5 and 6 in the Resource Booklet.

(d)* Using **Figs. 5 and 6** and your own knowledge and understanding, assess whether the sustainable management of energy has been successful at a local scale.

			[12]
Ppelling,	punctuation and gramma	r and the use of specialist to	

EXTRA ANSWER SPACE

If you need extra space use these lined pages. You must write the question numbers clearly in the margin.

© OCR 2024	J383/01	

.....

14

16

Copyright Information:

OCR is committed to seeking permission to reproduce all third-party content that it uses in the assessment materials. OCR has attempted to identify and contact all copyright holders whose work is used in this paper. To avoid the issue of disclosure of answer-related information to candidates, all copyright acknowledgements are reproduced in the OCR Copyright Acknowledgements booklet. This is produced for each series of examinations and is freely available to download from our public website (www.ocr.org.uk) after the live examination series.

If OCR has unwittingly failed to correctly acknowledge or clear any third-party content in this assessment material, OCR will be happy to correct its mistake at the earliest possible opportunity.

For queries or further information please contact the Copyright Team, The Triangle Building, Shaftesbury Road, Cambridge, CB2 8EA

OCR is part of the Cambridge Assessment Group; Cambridge Assessment is the brand name of University of Cambridge Local Examinations Syndicate (UCLES), which is itself a department of the University of Cambridge.



...day June 20XX – Morning/Afternoon

GCSE (9–1) Geography A (Geographical Themes) J383/01 Living in the UK Today

SAMPLE MARK SCHEME

Duration: 1 hour

MAXIMUM MARK 60

This document consists of 20 pages

MARKING INSTRUCTIONS

PREPARATION FOR MARKING

SCORIS

- 1. Make sure that you have accessed and completed the relevant training packages for on-screen marking: *scoris assessor Online Training*; OCR *Essential Guide to Marking*.
- 2. Make sure that you have read and understood the mark scheme and the question paper for this unit. These are posted on the RM Cambridge Assessment Support Portal <u>http://www.rm.com/support/ca</u>
- 3. Log-in to scoris and mark the **required number** of practice responses ("scripts") and the **required number** of standardisation responses.

YOU MUST MARK 10 PRACTICE AND 10 STANDARDISATION RESPONSES BEFORE YOU CAN BE APPROVED TO MARK LIVE SCRIPTS.

TRADITIONAL

Before the Standardisation meeting you must mark at least 10 scripts from several centres. For this preliminary marking you should use **pencil** and follow the **mark scheme**. Bring these **marked scripts** to the meeting.

MARKING

- 1. Mark strictly to the mark scheme.
- 2. Marks awarded must relate directly to the marking criteria.
- 3. The schedule of dates is very important. It is essential that you meet the scoris 50% and 100% (traditional 50% Batch 1 and 100% Batch 2) deadlines. If you experience problems, you must contact your Team Leader (Supervisor) without delay.
- 4. If you are in any doubt about applying the mark scheme, consult your Team Leader by telephone, email or via the scoris messaging system.

J383/01

- 5. Work crossed out:
 - a. where a candidate crosses out an answer and provides an alternative response, the crossed out response is not marked and gains no marks
 - b. if a candidate crosses out an answer to a whole question and makes no second attempt, and if the inclusion of the answer does not cause a rubric infringement, the assessor should attempt to mark the crossed out answer and award marks appropriately.
- 6. Always check the pages (and additional objects if present) at the end of the response in case any answers have been continued there. If the candidate has continued an answer there then add a tick to confirm that the work has been seen.
- 7. There is a NR (No Response) option. Award NR (No Response)
 - if there is nothing written at all in the answer space
 - OR if there is a comment which does not in any way relate to the question (e.g. 'can't do', 'don't know')
 - OR if there is a mark (e.g. a dash, a question mark) which isn't an attempt at the question.

Note: Award 0 marks – for an attempt that earns no credit (including copying out the question).

- 8. The scoris **comments box** is used by your Team Leader to explain the marking of the practice responses. Please refer to these comments when checking your practice responses. **Do not use the comments box for any other reason.** If you have any questions or comments for your Team Leader, use telephone, email or the scoris messaging system.
- 9. Assistant Examiners will send a brief report on the performance of candidates to their Team Leader (Supervisor) via email by the end of the marking period. The report should contain notes on particular strengths displayed as well as common errors or weaknesses. Constructive criticism of the question paper/mark scheme is also appreciated.

J383/01

10. Annotations

Annotation	Meaning

11. Subject-specific Marking Instructions

INTRODUCTION

Your first task as an Examiner is to become thoroughly familiar with the material on which the examination depends. This material includes:

- the specification, especially the assessment objectives
- the question paper and its rubrics
- the mark scheme.

You should ensure that you have copies of these materials.

You should ensure also that you are familiar with the administrative procedures related to the marking process. These are set out in the OCR booklet **Instructions for Examiners**. If you are examining for the first time, please read carefully **Appendix 5 Introduction to Script Marking: Notes for New Examiners**.

Please ask for help or guidance whenever you need it. Your first point of contact is your Team Leader.

USING THE MARK SCHEME

Please study this Mark Scheme carefully. The Mark Scheme is an integral part of the process that begins with the setting of the question paper and ends with the awarding of grades. Question papers and Mark Schemes are developed in association with each other so that issues of differentiation and positive achievement can be addressed from the very start.

This Mark Scheme is a working document; it is not exhaustive; it does not provide 'correct' answers. The Mark Scheme can only provide 'best guesses' about how the question will work out, and it is subject to revision after we have looked at a wide range of scripts.

The Examiners' Standardisation Meeting will ensure that the Mark Scheme covers the range of candidates' responses to the questions, and that all Examiners understand and apply the Mark Scheme in the same way. The Mark Scheme will be discussed and amended at the meeting, and administrative procedures will be confirmed. Co-ordination scripts will be issued at the meeting to exemplify aspects of candidates' responses and achievements; the co-ordination scripts then become part of this Mark Scheme.

Before the Standardisation Meeting, you should read and mark in pencil a number of scripts, in order to gain an impression of the range of responses and achievement that may be expected.

In your marking, you will encounter valid responses which are not covered by the Mark Scheme: these responses must be credited. You will encounter answers which fall outside the 'target range' of Bands for the paper which you are marking. Please mark these answers according to the marking criteria.

Please read carefully all the scripts in your allocation and make every effort to look positively for achievement throughout the ability range. Always be prepared to use the full range of marks.

LEVELS OF RESPONSE QUESTIONS:

The indicative content indicates the expected parameters for candidates' answers, but be prepared to recognise and credit unexpected approaches where they show relevance.

Using 'best-fit', decide first which set of level descriptors best describes the overall quality of the answer. Once the level is located, adjust the mark concentrating on features of the answer which make it stronger or weaker following the guidelines for refinement.

Highest mark: If clear evidence of all the qualities in the level descriptors is shown, the HIGHEST Mark should be awarded.

Lowest mark: If the answer shows the candidate to be borderline (i.e. they have achieved all the qualities of the levels below and show limited evidence of meeting the criteria of the level in question) the LOWEST mark should be awarded.

Middle mark: This mark should be used for candidates who are secure in the level. They are not 'borderline' but they have only achieved some of the qualities in the level descriptors.

Be prepared to use the full range of marks. Do not reserve (e.g.) highest level marks 'in case' something turns up of a quality you have not yet seen. If an answer gives clear evidence of the qualities described in the level descriptors, reward appropriately.

	AO1	AO2	AO3
Comprehensive	A range of detailed and accurate knowledge that is fully relevant to the question.	A range of detailed and accurate understanding that is fully relevant to the question.	Detailed and accurate interpretation through the application of relevant knowledge and understanding. Detailed and accurate analysis through the application of relevant knowledge and understanding. Detailed and substantiated evaluation through the application of relevant knowledge and understanding. Detailed and substantiated judgement through the application of relevant knowledge and understanding.
Thorough	A range of accurate knowledge that is relevant to the question.	A range of accurate understanding that is relevant to the question.	Accurate interpretation through the application of relevant knowledge and understanding. Accurate analysis through the application of relevant knowledge and understanding. Supported evaluation through the application of relevant knowledge and understanding. Supported judgement through the application of relevant knowledge and understanding.
Reasonable	Some knowledge that is relevant to the question.	Some understanding that is relevant to the question.	Some accuracy in interpretation through the application of some relevant knowledge and understanding. Some accuracy in analysis through the application of some relevant knowledge and understanding. Partially supported evaluation through the application of some relevant knowledge and understanding. Partially supported judgement through the application of some relevant knowledge and understanding.
Basic	Limited knowledge that is relevant to the topic or question.	Limited understanding that is relevant to the topic or question.	Limited accuracy in interpretation through lack of application of relevant knowledge and understanding. Limited accuracy in analysis through lack of application of relevant knowledge and understanding. Un-supported evaluation through lack of application of knowledge and understanding. Un-supported judgement through lack of application of knowledge and understanding.

Q	uesti	ion	Answer		Guidance
1	(a)	(i)	Large areas in Scotland (\checkmark) Covers most of Wales (\checkmark) Large area of N / NW England (\checkmark) Covers much of SW England (\checkmark) Covers some of Northern Ireland (\checkmark)	2	2 x 1 (✓)
		(ii)	A: Nuclear power station (\checkmark)	1	(✓)
	(b)		 Abrasion: Small rocks carried by the river wear away the bed and banks of the river (✓) Attrition: Pebbles and rocks collide with each other, reducing their size and making them smoother (✓) Hydraulic action: The power of moving water which is forced against river banks causing them to collapse and be washed away (✓) 	2	3 correct = 2 marks (✓) 1 or 2 correct = 1 mark (✓)
	(c)	(i)	Potential characteristics include: Steep slopes (✓) Uneven surface (✓) Presence of a waterfall (✓) Hard igneous rock (✓) Thin vegetation covering (✓)	3	3 x 1 (✓) for each valid idea interpreted from Fig . 2 No DEV required

Question	Answer	Marks	Guidance
(ii)	Water flows over hard and soft rock eroding the soft rock	3	$3 \times 1 (\checkmark)$ for each valid explanation of the stages in the
	more quickly than the hard rock at a point of weakness (\checkmark)		formation of a gorge
	Erosion by hydraulic action or abrasion leads to the		
	formation of a waterfall (\checkmark)		Response about the formation of a gorge must be
	A waterfall retreats upstream as erosion causes		appropriate for UK landscapes
	undercutting and an overhang collapses leaving a steep		
	gorge (✓)		No DEV required
(d)*	Case study: distinctive UK coastal landscape	8	Case study will be marked using 3 levels
	Level 3 (6–8 marks)		Case study responses will depend on candidate's area of
	An answer at this level demonstrates reasonable		study.
	knowledge of human activity at the chosen coastal		
	landscape (AO1) with reasonable understanding of how		Indicative content
	human activity has impacted the landscape (AO2). There		Human activity could include coastal management strategies:
	is a thorough evaluation of how far human activity has		Groynes
	positively impacted the coastal landscape (AO3)		Rip rap and rock armour Off-shore reef
	This will be shown by including well developed ideas		Sea wall
	This will be shown by including well-developed ideas about the impacts of human activity on the landscape.		Gabions
	about the impacts of numan activity of the failuscape.		Beach nourishment
	The answer must also include place-specific details of		Human activity could also include but is not restricted to:
	the distinctive landscape. Amount of relevant place-		Tourism
	specific detail determines credit within level.		Footpath trampling
			Sport
	There is a well-developed line of reasoning which is clear		Industry
	and logically structured. The information presented is		maashij
	relevant and substantiated.		Examples for the Norfolk coast in the UK.
			Example of well-developed ideas:
	Level 2 (3–5 marks)		It can be argued that human activity along the Norfolk coast
	An answer at this level demonstrates reasonable		has impacted the landscape in both positive and negative
	knowledge of human activity at the chosen coastal		ways. Blakeney salt marsh has been protected as a Site of
	landscape (AO1) with basic understanding of how human		Special Scientific Interest which ensures the habitats and
	activity has positively impacted the landscape (AO2).		ecosystems are studied and preserved. Coastal
	There is a reasonable evaluation of how far human		management can have unintentional negative impacts and
	activity has impacted the coastal landscape (AO3)		so schemes like the groynes which protect towns such as
			Sheringham and Cromer can then starve smaller villages of

Question	Answer	Marks	Guidance
	 This will be shown by including developed ideas about the impacts of human activity on the landscape. Developed ideas but no place-specific detail credited up to middle of level. There is a line of reasoning presented with some structure. The information presented is in the most-part relevant and supported by some evidence. 		coastal sediment down the coast, such as Happisburgh. This can impact the landscape negatively starving depositional features and leaving it open to increased coastal erosion. Overall human activity has been largely positive in terms of its impact on the coastal landscape as the management strategies have protected (marsh) and retained (beaches) areas as sympathetically as possible. Whilst some impacts can be negative such as loss of sediment, these have been factored in by decisions makers.
	 Level 1 (1–2 marks) An answer at this level demonstrates basic knowledge of human activity at the chosen coastal landscape (AO1) with basic understanding of how human activity has impacted the landscape (AO2). There is a basic evaluation of how far human activity has positively impacted the coastal landscape (AO3) This will be shown by including simple ideas about the impacts of human activity on the landscape. Simple ideas or appropriate named example only credited at bottom of level. The information is basic and communicated in an 		Example of developed ideas: Coastal management and conservation are examples of human activity along the Norfolk coast. This has impacted the landscape in both positive and negative ways. For example, Blakeney salt marsh has been protected as a Site of Special Scientific Interest which ensures the habitats and ecosystems preserved. Coastal management can have negative impacts and so schemes like the groynes which protect towns such as Sheringham can then starve places of coastal sediment down the coast, such as Happisburgh. Human activity can impact the coastal landscape but it is more positive than negative. Decision makers weigh up the impacts and the management strategies have kept beaches in place and protected the salt marsh.
	unstructured way. The information is supported by limited evidence and the relationship to the evidence may not be clear. 0 marks No response or no response worthy of credit.		Example of simple ideas: Human activity at the Norfolk coast includes tourism and coastal management. Coastal management has changed the look of the landscape. Tourism has led to increased litter. People want to look after the coast for tourists and keep it looking nice so they try to put things in place like bins to get tourist to come there still.

(Questi	on			Guidance
2	(a)	(i)	B: South East – Yorkshire and the Humber – Northern Ireland – Scotland (\checkmark)	1	(✓)
		(ii)	Reasons such as: Access to healthcare / medical treatment (\checkmark) Difference in social / housing conditions (\checkmark) Variation in income / standard of living (\checkmark) Difference in diet / malnourished / obesity (\checkmark) Number of smoking / alcohol related diseases (\checkmark)	2	2 x 1 (✓) for each valid reason
	(b)		Explanations such as: More geographically remote areas such as the Scottish highlands or the South West of England have poor transport links with little investment (\checkmark) which can stifle the economy as young people leave to find work elsewhere (DEV). Investment in the planned HS2 rail link will connect major cities in the North, such as Manchester and Birmingham, with the South (\checkmark) This investment may rebalance the economy and reduce the North/South divide for cities however it could increase the uneven development between rural and urban areas (DEV).	4	2 x 1 (✓) for identifying the investment in infrastructure 2 x 1 (DEV) for explanation of how investment in infrastructure contributes to uneven development
	(c)		Effects such as: Increased demand for medical treatment (✓) for diseases such as dementia / arthritis which puts strain on the NHS (DEV) Older generation takes care of grandchildren (✓) which reduces cost of childcare for parents (DEV)	4	 2 x 1 (✓) for identification of effects of an ageing population 2 x 1 (DEV) for explanation of the effects of ageing population Effects can be positive or negative Each valid explanation must be coherently linked to the effect identified

Question	Answer	Marks	Guidance
Question (d)	 Level 3 (5–6 marks) An answer at this level demonstrates thorough understanding of the impact of immigration on the UK (AO2). This will be shown by including well-developed ideas about both social and economic impacts. Level 2 (3–4 marks) An answer at this level demonstrates reasonable understanding of the impact of immigration on the UK (AO2). This will be shown by including developed ideas about social and/or economic impacts. Level 1 (1–2 marks) An answer at this level demonstrates basic understanding 	Marks 6	GuidanceAnswer will be marked using 3 levels.Level 1Max of Level 1 if 21st century is not addressedIndicative contentImpacts of immigration such as:Social:Strain on local services such as housing / schools / hospitalsBring their own culture such as food / customsConflict with locals / feeling that town is 'swamped'Economic:Increases workforce for low-paid / unpopular jobsFills gap in job market, such as nursing / constructionCompetition with local people for jobsContribute financially to local / national economyExamples of well-developed ideas:
			 Immigrants bring their own culture such as foods, customs and shops which can have a positive benefit to the local community. Immigrants need access to schools and doctors, putting a strain on these services and more staff may be needed to cope with the demand. Economically, immigration provides workforce, especially for unpopular, low paid jobs which locals will not do, such as fruit picking. Fills gaps in the labour market such as nursing which helps the NHS due to shortages in this industry, this benefits the national economy. Examples of developed ideas: Immigrants bring their own culture such as shops which can
			have a positive benefit to areas. Immigrants need schools

Question	Answer	Marks	Guidance
			and doctors, putting a strain on these services. Economically, immigration provides workforce, especially for unpopular, such as fruit picking. People available to do jobs such as nursing which helps the NHS due to shortages in this industry, this can benefits the economy.
			Examples of simple ideas: Immigrants compete for jobs with locals Puts pressure on schools or hospitals Bring their own food and language

C	Questi	on	Answer	Marks	Guidance
3	(a)	(i)	High urban density with little green space (\checkmark) A river runs through Rochdale (\checkmark) A river runs to the south of Rochdale (\checkmark)	1	(✓)
	(b)		Case study: flood event in the UK caused by extreme weather conditions In 2009 over 1300 properties in Cockermouth were flooded (✓), which included homes and businesses with an average cost of damage per home of £28000 (DEV). People were forced to abandon their homes due to the flood damage (✓) and some people could not return for more than three months, this caused distress and physiological damage (DEV)	4	 2 x 1 (✓) for effect of the flood 2 x 1 (DEV) for explanation of how the effect of the UK flood event impacted on people Explanation of the impact on people must be related to the effect of the flood event
	(C)	(i)	C: 8417 (✓)	1	(\checkmark)
		(ii)	Highland / upland area (✓) Over 350m (✓) Steeply sloping land (✓)	3	3 x 1 (\checkmark) for each valid point within the description
	(d)*		Level 4 (10–12 marks) An answer at this level demonstrates comprehensive knowledge of sustainable management of energy at a local scale (AO1) and comprehensive understanding of the success of the sustainable management (AO2). There will be a comprehensive analysis of the resources to determine whether the sustainable management of energy can be successful (AO3). This will be shown by including well-developed ideas about the sustainable management of energy at a local scale and whether these are successful. There is a well-developed line of reasoning which is clear and logically structured. The information presented is relevant and substantiated.	12	Indicative content Candidates should show good awareness of sustainable management of energy at a local scale Expect discussion of both sustainable management of energy and the success of sustainable management at a local scale Candidates should use Figs 5 and 6 and their own knowledge Candidates may notice from Fig. 5 the larger the wind turbine the greater the carbon dioxide is offset. From Fig. 6 candidates may notice the combination of energy sources used to generate electricity for the 1500 homes Candidates may suggest a range of sustainable management strategies Candidates may suggest that UK national energy strategies influence sustainable management strategies at a local scale

Question	Answer	Marks	Guidance
	Level 3 (7–9 marks)		Examples of well-developed ideas:
	An answer at this level demonstrates thorough		Local sustainable management plans are required to meet
	knowledge of sustainable management of energy at a		national targets and this helps to show their success in
	local scale (AO1) and thorough understanding of the		reducing carbon emissions. For example in Cambridge the
	success of the sustainable management (AO2). There will		local government is attempting to manage energy
	be a thorough analysis of the resources to determine		sustainably through investments in energy efficiency and
	whether the sustainable management of energy can be		renewable / low carbon energy projects to meet national
	successful (AO3).		targets. For example, when building new homes there is an
			aim to be 'zero carbon' through insulation to reduce heat loss
	This will be shown by including well-developed ideas		and solar panels are used to generate electricity. Residents
	about either sustainable management of energy or how		have reported a reduction in bills through the energy savings and therefor this can be said to be a success.
	sustainable management has been successful developed		and therefor this can be said to be a success.
	ideas about the other question focus (sustainable		Fire F and C show how renewable and alternative energies
	management or how sustainable management has been successful).		Figs 5 and 6 show how renewable and alternative energies can supply energy. Fig 5 shows that the largest wind turbine
	successiul).		offsets 1400 times more carbon than a 1kW wind turbine
	There is a line of reasoning presented with some structure.		which would power one home. Cambridge's County Council
	The information presented is in the most-part relevant and		has also used strategies to increase renewable energy
	supported by some evidence.		sources through wind farms and solar technologies as well
			as community energy networks for the heating of buildings.
	Level 2 (4–6 marks)		Fig. 6 shows a hybrid energy system where a combination of
	An answer at this level demonstrates reasonable		energy sources providing both heat and power largely from
	knowledge of sustainable management of energy at a		biomass supplies for 1500 homes. It is small scale but still
	local scale (AO1) and reasonable understanding of the		produces double the amount of energy and heat needed and
	success of the sustainable management (AO2). There will		can be sold back to the national grid or recycled.
	be a reasonable analysis of the resources to determine		
	whether the sustainable management of energy can be		Examples of developed ideas:
	successful (AO3).		Local governments have tried to have more sustainable
			management when meeting energy needs. In Cambridge the
	This will be shown by including developed ideas about		local government is managing energy sustainably through
	either sustainable management of energy or how		investments in energy projects in houses and wind turbines.
	sustainable management has been successful simple		For example, when building new homes they put in insulation
	ideas about the other question focus (sustainable		to reduce heat loss. Residents have reported smaller bills
	management or how sustainable management has been		through the energy savings which indicates some success.
	successful).		

Question	Answer	Marks	Guidance
	The information has some relevance and is presented with limited structure. The information is supported by limited evidence. Level 1 (1–3 marks) An answer at this level demonstrates basic knowledge of sustainable management of energy at a local scale (AO1) and basic understanding of the success of the sustainable management (AO2). There will be a basic analysis of the resources to determine whether the sustainable management of energy can be successful (AO3). This will be shown by including simple ideas about sustainable management of energy or how sustainable management has been successful. The information is basic and communicated in an unstructured way. The information is supported by limited evidence and the relationship to the evidence may not be clear. 0 marks No response or no response worthy of credit.		Fig 5 shows how bigger wind turbines make more energy and offset more carbon and Cambridge's County Council has increased renewable energy through wind farms. Fig. 6 shows a hybrid energy system where a combination of energy sources providing both heat and power for 1500 homes. It is small scale but still produces much more energy and heat than needed. Examples of simple ideas: Local governments have tried to have more sustainable management when meeting energy needs. In Cambridge the local government have built wind turbines. Fig 5 shows how wind turbines make lots of energy for houses and so Cambridge County Council will make more renewable energy through wind farms.
	Spelling, punctuation and grammar and the use of specialist terminology (SPaG) are assessed using the separate marking grid in Appendix 1.	3	

APPENDIX 1

Spelling, punctuation and grammar and the use of specialist terminology (SPaG) assessment grid *

High performance 3 marks
 Learners spell and punctuate with consistent accuracy Learners use rules of grammar with effective control of meaning overall
 Learners use a wide range of specialist terms as appropriate
Intermediate performance 2 marks
 Learners spell and punctuate with considerable accuracy Learners use rules of grammar with general control of meaning overall Learners use a good range of specialist terms as appropriate
Threshold performance 1 mark
 Learners spell and punctuate with reasonable accuracy Learners use rules of grammar with some control of meaning and any errors do not significantly hinder overall Learners use a limited range of specialist terms as appropriate
0 marks
 The learner writes nothing The learner's response does not relate to the question The learner's achievement in SPaG does not reach the threshold performance level, for example errors in spelling, punctuation and grammar severely hinder meaning

Assessment Objectives (AO) grid

Question	AO1	AO2	AO3	AO4	Marks	SPaG
1(a)(i)				2	2	
1(a)(ii)			1		1	
1(b)	2				2	
1(c)(i)			3		3	
1(c)(ii)		3			3	
1(d)	2	2	4		8	
2(a)(i)				1	1	
2(a)(ii)			2		2	
2(b)	2	2			4	
2(c)	2	2			4	
2(d)		6			6	
3(a)(i)			1		1	
3(b)	2	2			4	
3(c)(i)				1	1	
3(c)(ii)				3	3	
3(d)	4	4	4		12	3
Total	14	21	15	7	57	3

J383/01

Awarding Spelling, Punctuation and Grammar to scripts with a coversheet

1. If a script has a scribe cover sheet it is vital to check which boxes are ticked and award as per the instructions and grid below

a. Assess the work for SPaG in accordance with the normal marking criteria. The initial assessment must be made as if the candidate had not used a scribe (or word processor) and was eligible for all the SPaG marks.

b. Check the cover sheet to see what has been dictated (or what facilities were disabled on the word processor) and therefore what proportion of marks is available to the candidate.

c. Convert the SPaG mark to reflect the correct proportion using the conversion table given below.

SPaG mark awarded	Mark if candidate eligible for one third (e.g. grammar only)	Mark if candidate eligible for two thirds (e.g. grammar and punctuation only)		
0	0	0		
1	0	1		
2	1	1		
3	1	2		
4	1	3		
5	2	3		

2. If a script has a word processor cover sheet attached to it the candidate can still access SPaG marks (see point 1 above) unless the cover sheet states that the checking functionality is enabled, in which case no SPaG marks are available.

3. If a script has a word processor cover sheet AND a scribe cover sheet attached to it, see point 1 above.

4. If the script has a transcript, Oral Language Modifier, Sign Language Interpreter or a Practical Assistant cover sheet, award SPaG as normal.

5. If you come across a typewritten script without a cover sheet please check with the OCR Special Requirements Team at who srteam@ocr.org.uk can check what access arrangements were agreed.