

SPECIMEN

GCSE Geography B

B563/A772: Key Geographical Themes (Foundation and Higher Tier)

Resource Booklet

B563/01/02RB A772/01/02RB

INSTRUCTIONS TO CANDIDATES

• This Resource Booklet contains resources for B563/01, B563/02 and A772/01, A772/02. The questions tell you which resources you need to use.

INFORMATION FOR CANDIDATES

 The following abbreviations may be used: MEDC – More Economically Developed Country LEDC – Less Economically Developed Country EU – European Union which includes the United Kingdom

INSTRUCTION TO EXAMS OFFICER / INVIGILATOR

• Do not send this Resource Booklet for marking; it should be retained in the centre or recycled. Please contact OCR copyright if you wish to re-use it.

CONTENTS OF THE RESOURCE BOOKLET

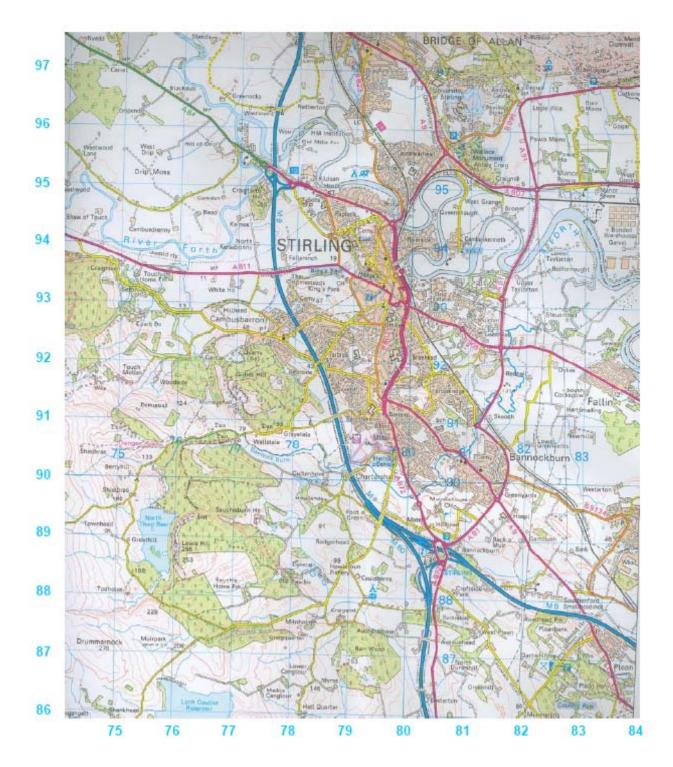
- Fig. 1 OS map extract of Stirling, Scotland (for use with B563 Full Course and A772 Short Course)
- Fig. 2 Storm hydrograph of Bannock Burn at 745902 (B563, A772)
- Fig. 3 Cross section of the river at 829930 (B563, A772)
- Fig. 4 Major earthquakes of the San Andreas Fault, California, USA (B563)
- Fig. 5 Survivors of the Northridge earthquake, California, USA (B563)
- Fig. 6 The Brandt Line (B563, A772)

This document consists of 8 printed pages.

 SP (SLM) T12103
 © OCR 2012
 A/501/5664
 OCR is an exempt Charity
 Turn over

Fig. 1 OS map extract of Stirling, Scotland

(For use with A772 question 1 and B563 question 1)



ÓS	Ordnanc Survey®	e					
ROADS AND F	-		HE	IGHTS AND) NATUR	AL FEATU	RES
Service Service 7 Junctio	area n number			Ground surv Air survey he Vertica		mean sea leve the first height	ts are to the nearest metre above al. Where two heights are shown, is to the base of the triangulation second (in brackets) to the highes of the hill
M I or A 6(N A35 A30 B3074	1) Motorway Dual carriageway Main road Secondary road Narrow road with	passing places	Loose	rock Boulder	rs Outere		Contours may be at 5 or 10 metres vertical interval
>>>>>>>>>>>>>>>>>>>>>>>>>>>>>>>>>>>>>>	Gradient: steeper th Ferry; Ferry P - pa	ore than 4 m wide s than 4 m wide r track, fenced and u an 20% (1 in5); 14% (1		^{g⁄,} (1 in 5)			
	DN Limits of vegetation a Coniferous trees Non-coniferous trees Coppice	ante en Bra	rub acken, h		-	Orchard	
Current or former place of worship Bui Bui Classified Bus Classified Bus Classified Bus Classified Bus Classified Bus Classified Bus Classified Bus Classified Bus Classified Bus Classified Bus Classified Bus Bus Classified Bus Bus Bus Bus Bus Bus Bus Bus	ce of worship {	er hostel FB e; beacon Mc PC FB	/BS G H D; MS Dn D I Sta	Gravel pit Other pit or quarry Boundary por Cattle grid Clubhouse Footbridge Milepost ; mil Monument Post office Police station School	st/stone	and pit ndfill site or ag/spoil heap	
	nd pump; wind turbine ctricity transmission line pes	TH NT •W		Town hall Normal tidal I Well; spring	imit		

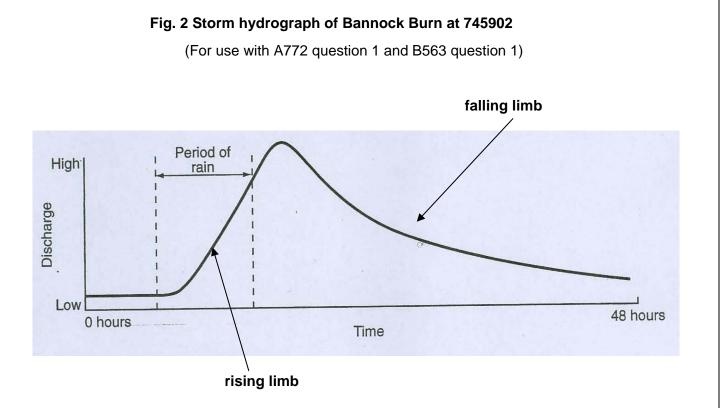


Fig. 3 Cross section of the river at 829930

(For use with A772 question 1 and B563 question 1)

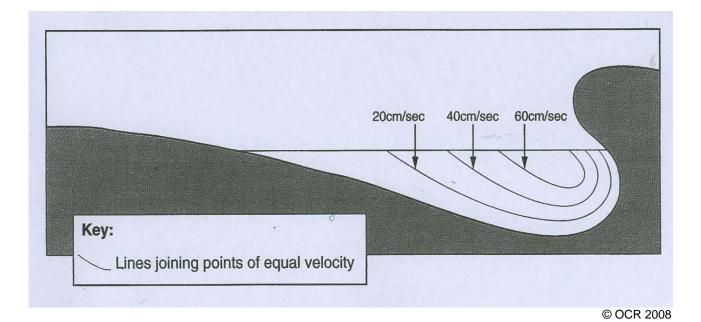
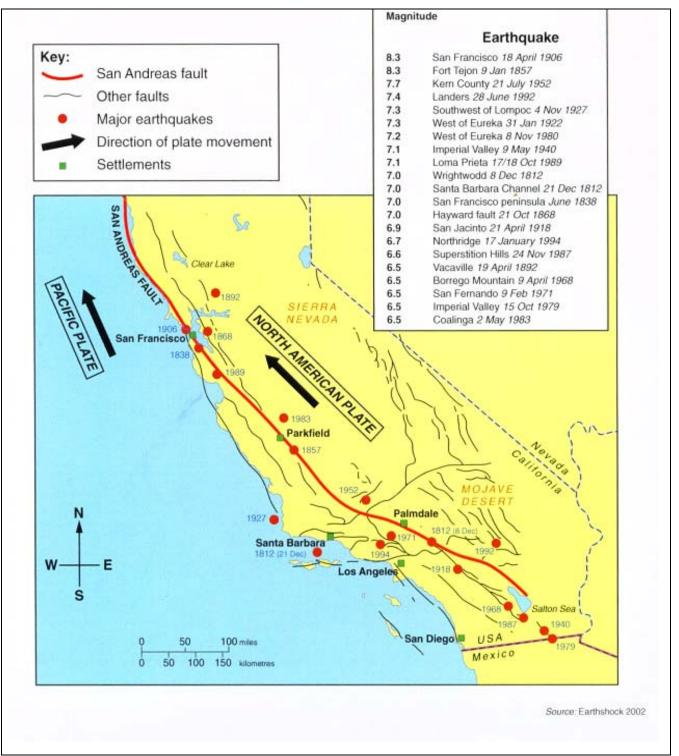


Fig. 4 Major earthquakes of the San Andreas Fault, California, USA

(For use with B563 question 2)



After ML Design, from Earthshock by Andrew Robinson, Thames & Hudson Ltd., London, 2001

Fig. 5 Survivors of the Northridge earthquake, California, USA

(For use with B563 question 2)



From *geog.1* by Rosemarie Gallagher, Richard Parish, Janet Williamson, Tony Stone Images, Oxford University Press, 2000, page 111

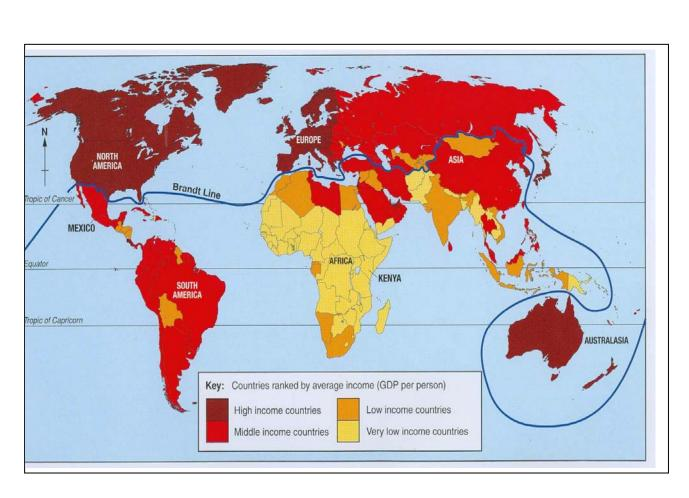


Fig. 6 The Brandt Line

(For use with A772 question 2 and B563 question 3)

SPECIMEN

Copyright Acknowledgements:

Sources

Fig. 1: Reproduced by permission of Ordnance Survey on behalf of HMSO. © Crown copyright 2008. All rights reserved. Ordnance Survey License number 100043707.

Fig. 4: After ML Design, from Earthshock by Andrew Robinson, Thames & Hudson Ltd., London, 2001

Fig. 5: From geog.1 by Rosemarie Gallagher, Richard Parish, Janet Williamson, Tony Stone Images, Oxford University Press, 2000, page 111

8

Permission to reproduce items where third-party owned material protected by copyright is included has been sought and cleared where possible. Every reasonable effort has been made by the publisher (OCR) to trace copyright holders, but if any items requiring clearance have unwittingly been included, the publisher will be pleased to make amends at the earliest opportunity.

OCR is part of the Cambridge Assessment Group. Cambridge Assessment is the brand name of University of Cambridge Local Examinations Syndicate (UCLES), which is itself a department of the University of Cambridge.

© OCR 2012

SPECIMEN